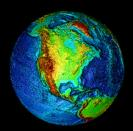
Components Acquisition generation of

# RS Data



M.H. Mohamed Rinos Senior Lecturer in GIS


## **Remote Sensing**

The fundamental principles of remote sensing derive from the characteristics and interactions of Electromagnetic radiation (EMR) as it propagates from source to sensor.

## SIX STAGES IN REMOTE SENSING



Stage-1. Source of energy Stage-2. Transmission of EMR towards the Object Stage-3. Interaction of EMR with the Object Stage-4. Transmission of Interacted EMR towards the Sensor Stage-5. Recording of the Image by the Detector Stage-6. Analysis of the Imagery

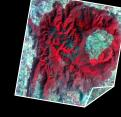


8. Remote Sensing System









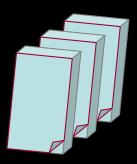
4. Image Interpreter






5. User









- Target component
- Most complex
- Comprises biological and Nonbiological components

This is the most important Component because all our efforts and technologies are used to Ultimately understand and manage this component




 Via media between Landscape/ satellite, Satellite/ground station

Any disturbing factor in this component for example clouds will negatively affect data acquisition





**Remote Sensing System** 



A device that records information on earth features

Two Types








 Aerial Photography: Similar to normal Photography – the camera is in the Flying aeroplane at a height of 1.5 km and it gives a 3D nature

 Satellite: The sensors are fixed on a satelite revolving at a height of 800 – 900 km

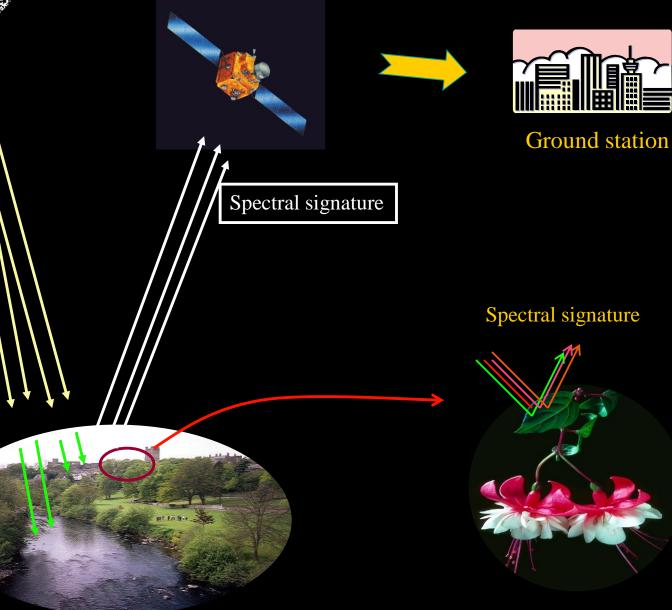
## Major Components in Remote Sensing Image Interpreter

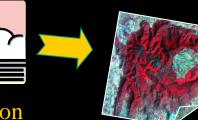
The scientist who delineates the imagery is called Image interpreter. He gives meaning to the image based on the Tone, Texture, Size, Shape, etc.



Persons or Government officials who plan the resource management with the help of satellite data are called user


#### Acquisition of Remote Sensing Data

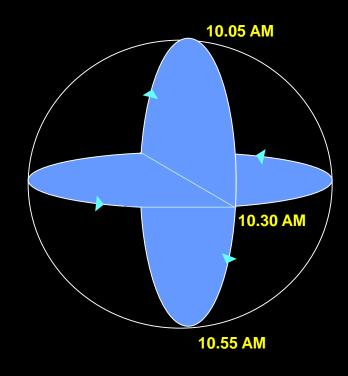




Spectral signature







111 min. – one full cycle
55.5 min – descending node
55.5 min – ascending node
12 – 13 cycle / day

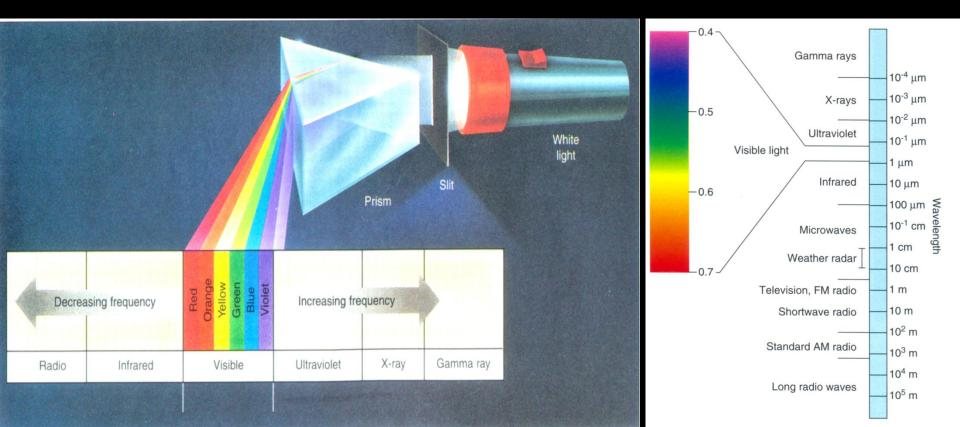






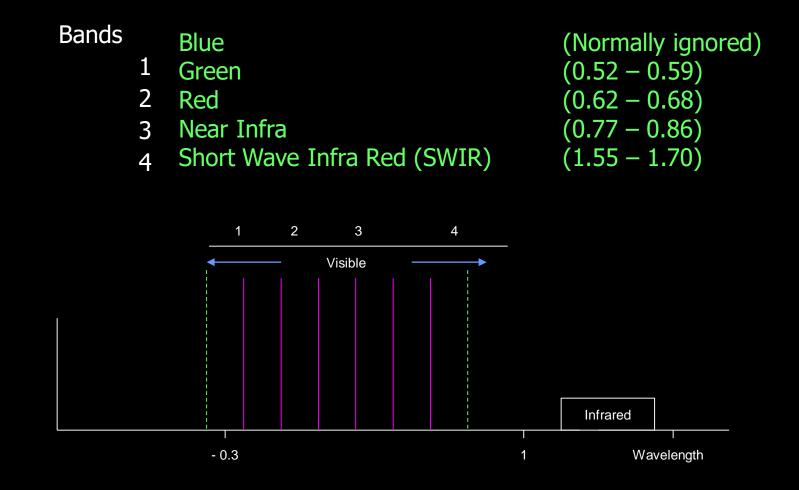


Electromagnetic spectrum: Energy is carried through space as electromagnetic waves. one of the familiar electromagnetic waves is visible light.



It can be explained in terms of wavelength as well as in terms of DN-value

The part of the electromagnetic spectrum which is used in Remote sensing is divided into a specific number of segments (which varies from sensor to sensor) for example in IRS 1C LISS III following are the bands



#### Bands and their Uses:

- Band 1:  $(0.52 0.59) \mu m$ : Designed to measure green reflectance peak of vegetation. Useful for vegetation discrimination and vigor assessment
- Band 2:  $(0.63 0.68) \mu m$ : Designed for chlorophyll absorption detection important for vegetation discrimination
- Band 3:  $(0.77 0.86) \mu m$ : Useful for determining vegetation type, vigor, and biomass content. Also useful for delineating water bodies and for soil moisture discrimination
- Band 4:  $(1.55 1.70) \mu m$ : Indicative of soil and vegetation moisture content. Also useful for differentiating snow from clouds.

#### Types of Satellites

**Geostationary:** Satellites rotate around the earth at the same speed as the earth rotates on its axis. Thus these satellites remain stationary at an altitude of about 36,000 km with reference to earth's particular location

**Eg. INSAT Series** 

**Purpose: Meteorology and Communication** 

**Sun-Synchronous:** These satellites are at lower altitude (700 – 900 km), operate in a near circular, sun synchronous, near polar orbit so as to get the systematic and repetitive acquisition of data of the full earth's surface under nearly constant illumination condition.

Eg. IRS Series

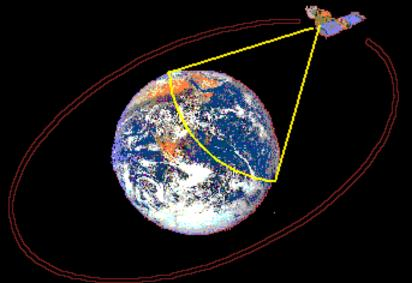
Purpose: Resources Mapping

## **GEOSTATIONARY ORBITS**

Altitudes of approximately 36,000 km

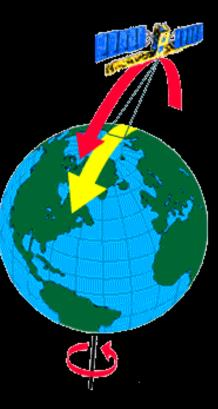
 Revolve at speeds which match the rotation of the Earth so that they seem stationary, relative to the Earth's surface

This allows the satellites to observe and collect information continuously over specific areas

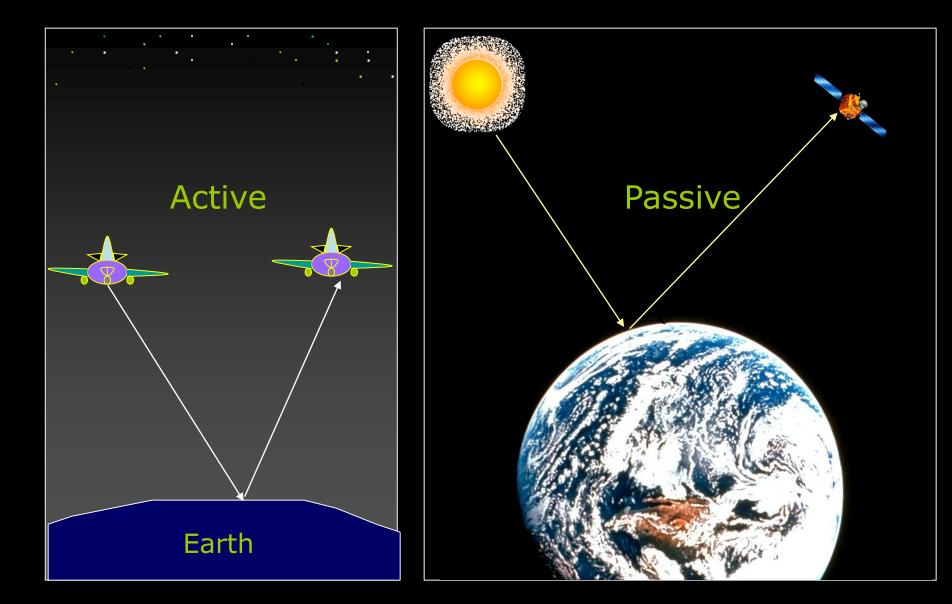


## **NEAR-POLAR ORBITS**

- The orbit is inclined relative to polar axis.
- Some of these satellites' orbits are also sun-synchronous. This means that they cover each area of the world at a constant local time of day called local sun time.

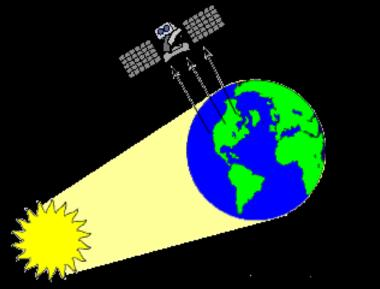


**Types of Remote Sensing** 



#### **PASSIVE SENSORS**


- Remote sensing systems which measure energy that is naturally available are called passive sensors.
- Passive sensors can only be used to detect energy when the naturally occurring energy is available.



#### **ACTIVE SENSORS**

- Active sensors, on the other hand, provide their own energy source for illumination.
- The sensor emits radiation which is directed toward the target to be investigated.

• Eg: RADAR



## Thank You

